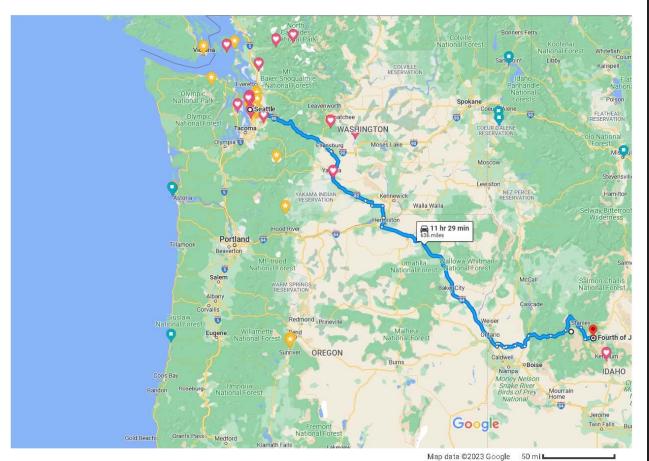


Outline

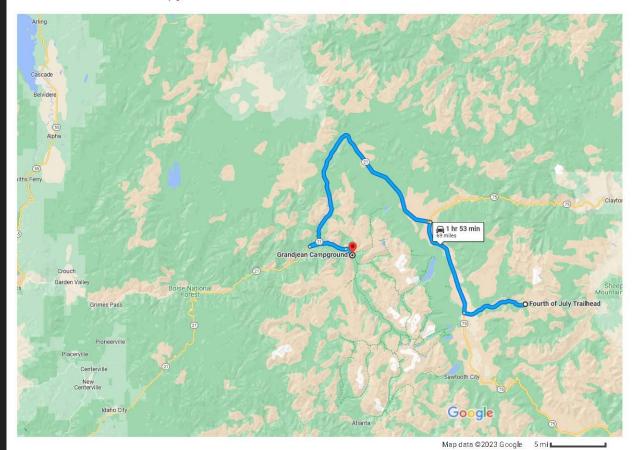
- 1. Two trips in Idaho, trailheads close together
 - a. Sawtooth Grand Loop
 - i. July 24-29, 2020
 - ii. With 3 friends
 - iii. 72 miles
 - iv. 13,300 feet climbed
 - b. White Cloud Range
 - i. August 15-19, 2022
 - ii. Solo
 - iii. 45 miles
 - iv. 8,800 feet climbed
 - c. For each trip
 - i. Route
 - ii. Photos
 - iii. Pros and cons
 - iv. Alternative route for White Clouds
 - v. Feasibility for electric car
 - vi. Questions

Seattle, Washington to Fourth of July Trailhead, Stanley, ID Drive 636 miles, 11 hr 29 min 83278

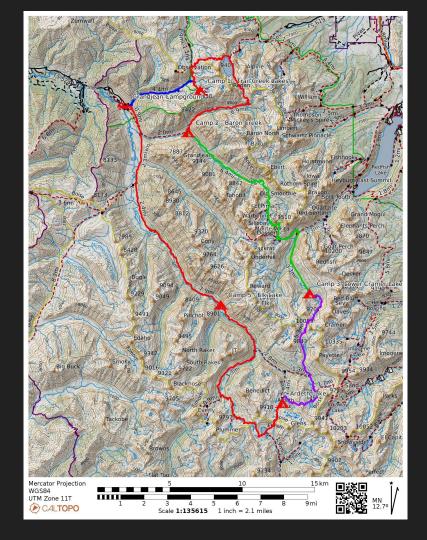


Google Maps

Fourth of July Trailhead, Stanley, ID 83278 to Grandjean Drive 69.0 miles, 1 hr 53 min Campground, Boise National Forest, Forest Rd 524, Lowman, ID 83637



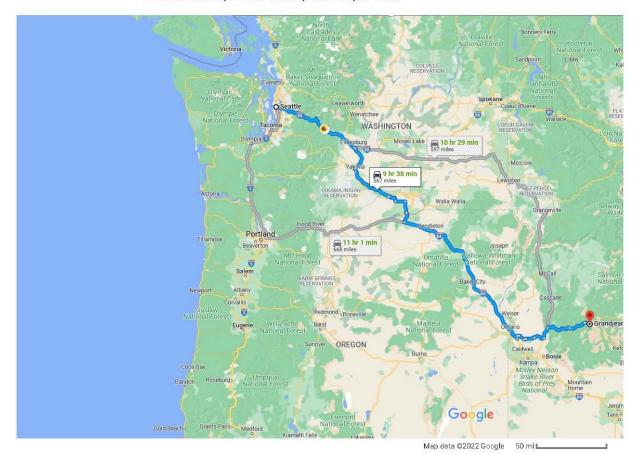
Sawtooth
Grand
Loop
July 24-29,
2020



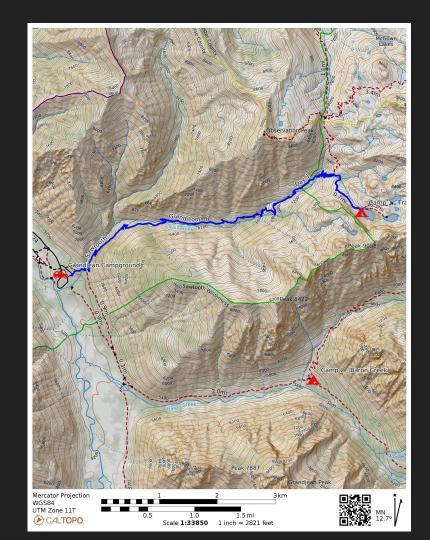
Driving to the Sawtooth Grand Loop trailhead

Google Maps

Seattle, Washington to Grandjean Campground, Boise National Forest, Forest Rd 524, Lowman, ID 83637 Drive 567 miles, 9 hr 38 min



Day 1 Grandjean
Campground
to Trail Creek
Lakes, 6.1
miles

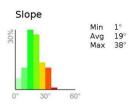



Sawtooth Grand Loop - Day 1 range 5177' to 7986' gain 2812' loss 10' exaggeration 4.6x





















Day 2 - Trail Creek Lakes to Baron Creek, 13.5 miles

















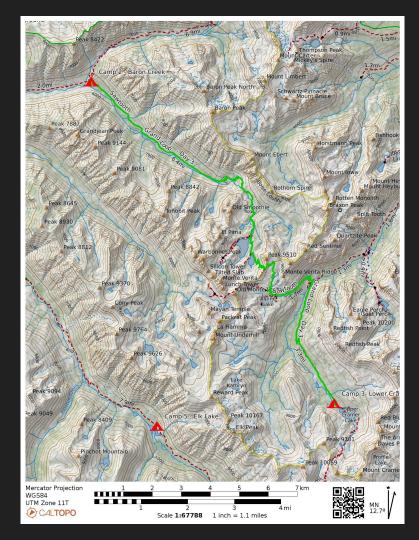


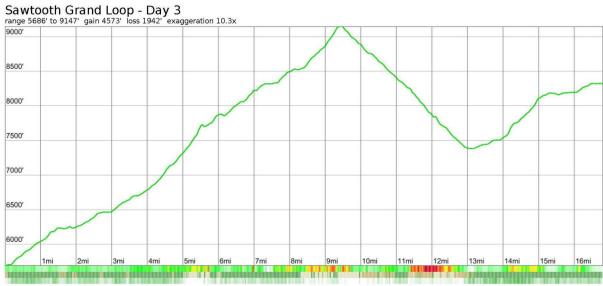


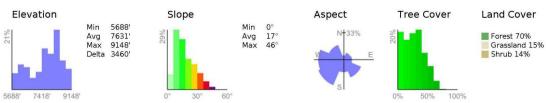




Day 3 - Baron Creek to Cramer Lake, 16.8 miles













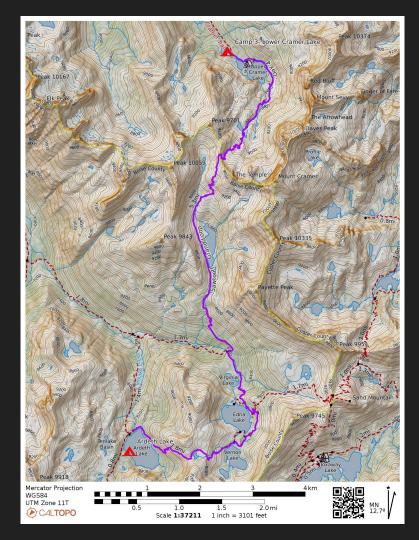








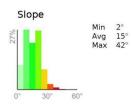
Day 4 -Cramer Lake to Ardeth Lake, 10.6 miles






























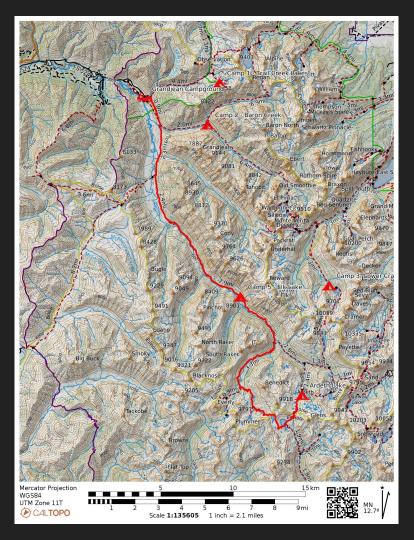








Day 5 -Ardeth Lake to Grandjean Campground, 25.9 miles



Grand Sawtooth Loop Day 5 - a long day ending with thunder and lightning range 5174' to 8944' gain 1719' loss 4780' exaggeration 14.5x



Slope Angle (top), Land Cover (middle), Tree Cover (bottom)




















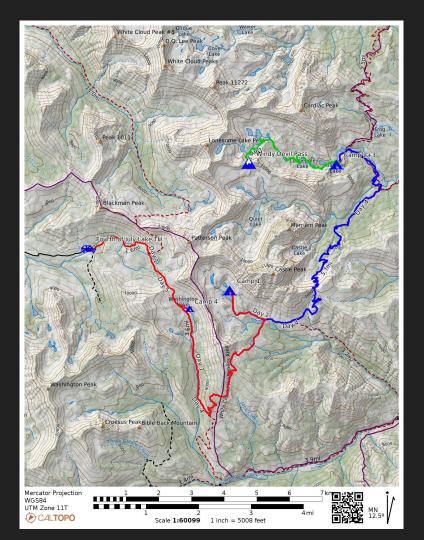


Can this trip be done in an electric car?

- Probably
- 2. From Boise
 - a. It's about 206 miles roundtrip from Boise, which has lots of chargers
 - i. My electric car has a 320 mile range
 - ii. Battery loss during backpack about 3%
 - b. Possible emergency chargers in Couch, Idaho, on route
 - c. Or return via Stanley, Idaho, which is 59 miles from the trailhead, which has level 2 chargers
- 3. From Hailey, Idaho
 - a. Level 3 chargers in Hailey priced at 19 cents per Kwh
 - b. 334 miles round trip from Hailey to Grandjean Campground
 - c. But charging options in Stanley, which is on route
- 4. Adapters
 - a. Need CSS adapter for Hailey Level 3 chargers
 - b. Need NEMA 14-50 adapter for Stanley



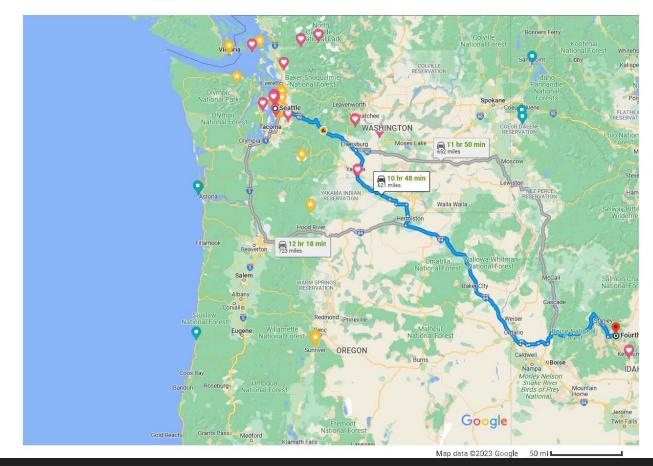
White Clouds August 15-19, 2022



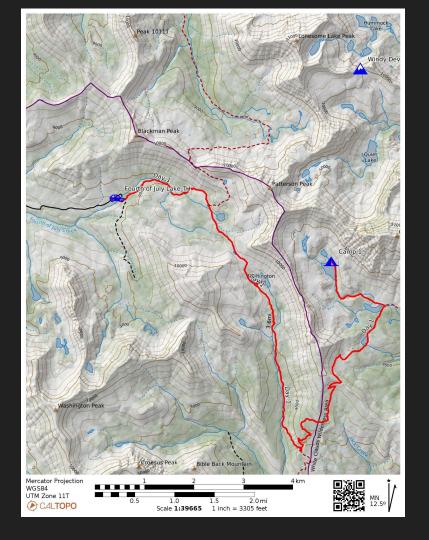
Driving to White Clouds trailhead

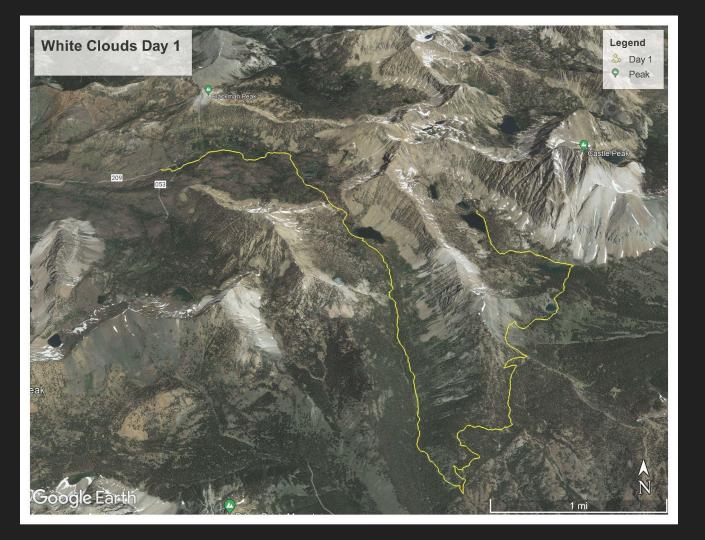


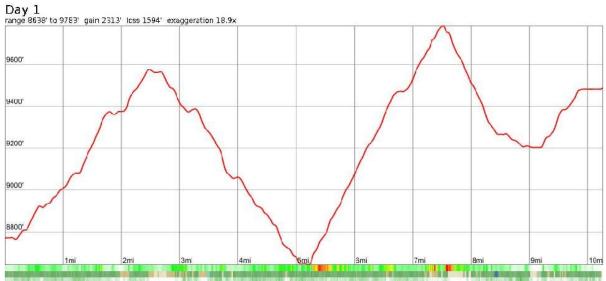
Seattle, Washington to Fourth of July Trailhead, Stanley, ID Drive 621 miles, 10 hr 48 min 83278



White Clouds Day 1 - Fourth of July trailhead to Upper Chamberlain Lake, 10.3 miles

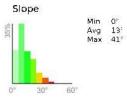


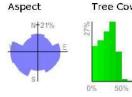




Slope Angle (top), Land Cover (middle), Tree Cover (bottom)











100%










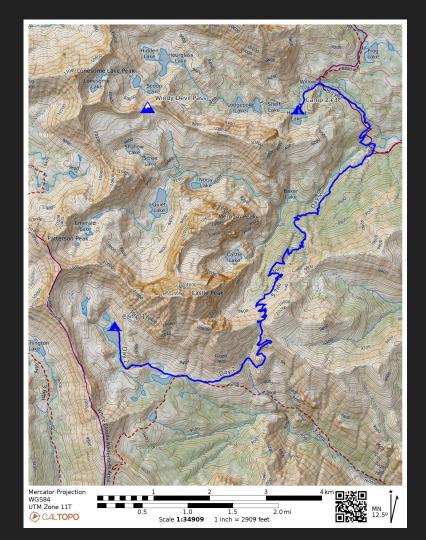






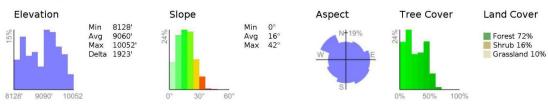


White Clouds
Day 2 - Upper
Chamberlain
Lake to
Hatchet Lake,
10 miles





Slope Angle (top), Land Cover (middle), Tree Cover (bottom)




















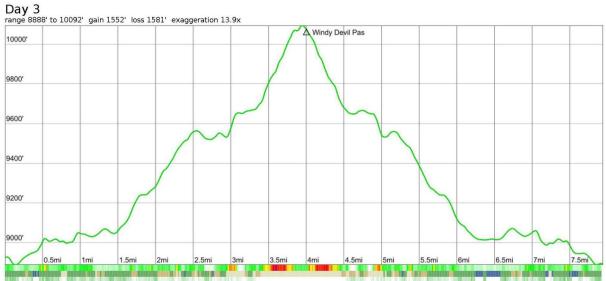






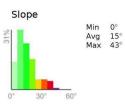
White Clouds
Day 3 Hatchet Lake
to Windy Devil
Pass through
Boulder Chain
Lakes, 8 miles







Slope Angle (top), Land Cover (middle), Tree Cover (bottom)



























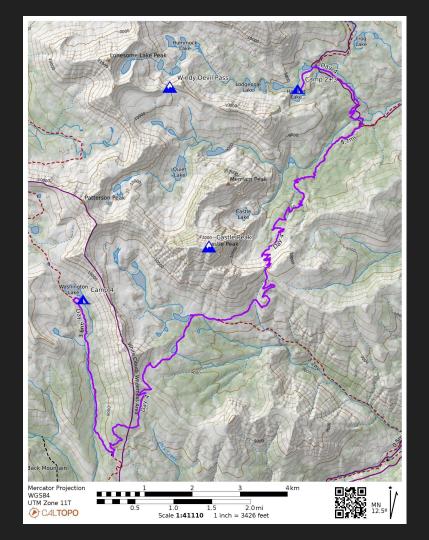








White Clouds
Day 4 Hatchet Lake
to Washington
Lake, 14.6
miles








Slope Angle (top), Land Cover (middle), Tree Cover (bottom)




























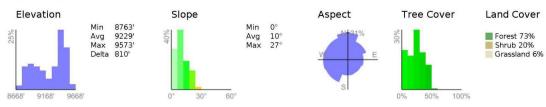


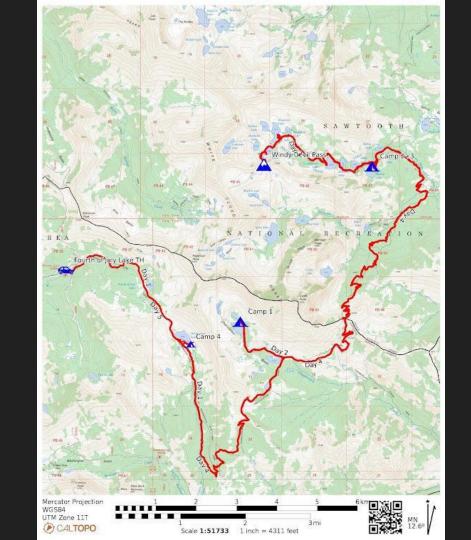
White Clouds
Day 5 Washington
Lake to Fourth
of July
trailhead, 3.3
miles





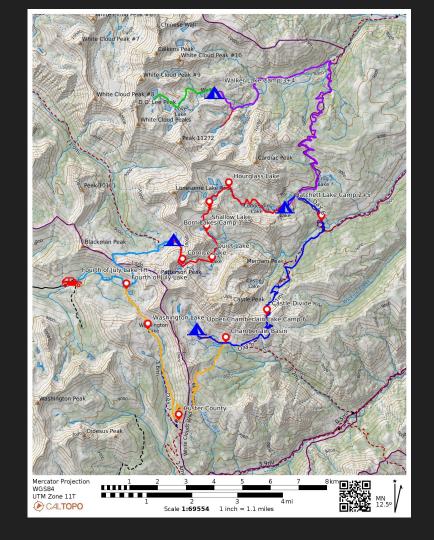
Slope Angle (top), Land Cover (middle), Tree Cover (bottom)





White Clouds alternative route

- 1. Route I originally posted on Mountaineers website for July 2022, cancelled due to discussion with Ranger about late snow at 2 passes, and rescheduled to August 14-20, 2022; Can see detailed description on website
- 2. Includes 2 lake basins
 - a. Boulder Chain Lakes (which I did visit)
 - b. Big Boulder Lakes
 - Includes off-trail section from Antz Basin to Born Lakes
 - Steep descent, varying reports of difficulty



Can this trip be done in an electric car?

- 1. Probably
- 2. From Boise?
 - a. It's about 316 miles roundtrip from Boise, which has lots of chargers
 - i. My electric car has a 320 mile range
 - ii. Battery loss during backpack about 3%
 - b. Probably not possible
 - c. Possible emergency chargers in Couch, Idaho, on route
 - d. Or stop in Stanley, Idaho, which is 59 miles from the trailhead, which has level 2 chargers
- 3. From Hailey, Idaho
 - a. Level 3 chargers in Hailey priced at 19 cents per Kwh
 - b. 136 miles round trip from Hailey to Grandjean Campground
 - c. Also, charging options in Stanley, which is short detour from direct route
- 4. What I did
 - a. Charged to 100% in Bellevue, Idaho
 - b. After backpack, drove directly to Ontario and charged.
 - c. 252 total miles
- 5. Adapters
 - a. Need CSS adapter for Hailey Level 3 chargers
 - b. Need NEMA 14-50 adapter for Stanley
- 6. Suggest you bring a spare tire; sharp rocks on 10 mile gravel access road



Logistics

- 1. When to go
 - a. Sawtooth Grand Loop
 - Lorain's guide book says July to mid-October
 - ii. We did it July 24-29, 2020. No snow encountered.
 - b. White Clouds
 - Lorain's guide books say mid-July to early October
 - ii. I originally scheduled it for late July, but changed to mid-August based on calls with Ranger
 - c. Confirm with Ranger in Stanley; very helpful
- 2. Maps
 - a. Sawtooth & White Cloud Mountains Trail Map Map (July 1, 2020) by Adventure Maps
- 3. Guide books
 - a. Backpacking Idaho, From Alpine Lakes to Desert Canyons (2nd edition), Douglas Lorain
 - b. Trails of the Sawtooth and Boulder-White Cloud Mountains (6th edition), Margaret Fuller
- 4. Permits
 - a. Self-issue at trailhead; no quotas

- 5. Suggested gear
 - a. Standard backpacking gear
 - i. Keep it light long distances, higher elevations, lots of ascent
 - b. Bear cans?
 - i. Not required; I took Ursack
 - c. Poles for stream crossings
 - d. Footwear I used low light hikers
- 6. Possible Gateway towns, places to stay going to or from trip
 - a. Sawtooth Grand Loop
 - i. I did not stay in any towns before or after; COVID-19
 - 1. Other 3 stayed in lodge Haven Hot Springs, in Lowman, Idaho
 - ii. Sacajawea Hot Springs is a natural hot spring, short distance from the trailhead
 - b. White Clouds
 - i. I stayed the night in Bellevue, Idaho
 - ii. Other options: Sun Valley, Hailey, Stanley

Are these good trips for you?

Pros

- 1. Fantastic scenery
- 2. No quotas or permit limits
- 3. Good camping options
- 4. Plenty of water
- 5. Lots of swimmable lakes
- 6. Bugs not bad in July or August

Cons

- 1. Weekends may be crowded
 - a. I did White Clouds Monday to Friday; Friday at Washington Lake was crowded
- 2. Long drive (but less than Sierras)
- 3. High elevations, up to 10,000'
- 4. Motorcycles allowed on part of White Clouds route

